

## India Meteorological Department (Ministry of Earth Sciences)

### **BULLETIN NO. 27 (BOB/03/2022)**

TIME OF ISSUE: 0545 HOURS IST DATED: 11.05.2022

FROM: INDIA METEOROLOGICAL DEPARTMENT (FAX NO. 24643965/24699216/24623220)

TO: CONTROL ROOM, NDM, MINISTRY OF HOME AFFAIRS (FAX.NO. 23093750)

CONTROL ROOM NDMA (FAX.NO. 26701729)

**CABINET SECRETARIAT (FAX.NO.23012284, 23018638)** 

PS TO HON'BLE MINISTER FOR S & T AND EARTH SCIENCES (FAX

NO.23316745)

SECRETARY, MOES (FAX NO. 24629777)

H.Q. (INTEGRATED DEFENCE STAFF AND CDS) (FAX NO. 23005137/23005147)

**DIRECTOR GENERAL, DOORDARSHAN (23385843)** 

**DIRECTOR GENERAL, AIR (23421105, 23421219)** 

**PIB MOES (FAX NO. 23389042)** 

**UNI (FAX NO. 23355841)** 

D.G. NATIONAL DISASTER RESPONSE FORCE (NDRF) (FAX NO. 26105912, 2436 3260)

**DIRECTOR, PUNCTUALITY, INDIAN RAILWAYS (FAX NO. 23388503)** 

ADMINISTRATOR, ANDAMAN & NICOBAR ISLANDS (FAX NO. 03192- 232656)

CHIEF SECRETARY, TAMIL NADU (FAX NO 044-25672304)

CHIEF SECRETARY, PUDUCHERRY (FAX NO 0413-2334145)

CHIEF SECRETARY, ANDHRA PRADESH (FAX NO. 0863-2441029, 08645-246600)

CHIEF SECRETARY, ODISHA (FAX NO. 0674-2536660)

CHIEF SECRETARY, WEST BENGAL (FAX NO. 033-22144328)

Sub: Severe Cyclonic Storm 'ASANI' weakened into a Cyclonic Storm over Westcentral Bay of Bengal - CYCLONE WARNING for Andhra Pradesh coast (Red Message)

The Severe Cyclonic Storm 'Asani' (pronounced as Asani) over westcentral Bay of Bengal moved west-northwestwards with a speed of 12 kmph during past 06 hours, weakened into a Cyclonic Storm and lay centered at 0230 hours IST of 11<sup>th</sup> May, over same region near latitude 15.6°N and longitude 81.3°E, about 60 km south-southeast of Machilipatnam (Andhra Pradesh), 180 km south-southwest of Kakinada (Andhra Pradesh), 310 km southwest of Visakhapatnam (Andhra Pradesh), 550 km south-southwest of Gopalpur (Odisha) and 660 km southwest of Puri (Odisha).

It is very likely to move nearly northwestwards for next few hours and reach Westcentral Bay of Bengal close to Andhra Pradesh coast. Thereafter, it is very likely to recurve slowly north-northeastwards, move along Machilipatnam, Narsapur, Yanam, Kakinada, Tuni & Visakhapatnam coasts and emerge into westcentral Bay of Bengal off North Andhra Pradesh coasts by today evening. Then it is likely to move northeastwards towards northwest Bay of Bengal. It is likely to weaken gradually into a depression by 12<sup>th</sup> May morning.

The cyclonic storm is under the continuous surveillance of Doppler Weather Radar (DWR) at Machilipatnam (Andhra Pradesh).

Forecast track and intensity are given in the following table:

Date/Time(IST)	Position (Lat. <sup>0</sup> N/ long. <sup>0</sup> E)	Maximum sustained surface wind speed (Kmph)	Category of cyclonic disturbance
11.05.22/0230	15.6/81.3	80-90 gusting to 100	Cyclonic Storm
11.05.22/0530	16.1/81.4	75-85 gusting to 95	Cyclonic Storm
11.05.22/1130	16.5/81.8	70-80 gusting to 90	Cyclonic Storm
11.05.22/1730	16.8/82.3	60-70 gusting to 80	Cyclonic Storm
11.05.22/2330	17.1/82.8	50-60 gusting to 70	Deep Depression
12.05.22/1130	17.5/83.6	40-50 gusting to 60	Depression

#### Warnings:

### (i) Rainfall (warning graphics enclosed)

11<sup>th</sup> May: Light to moderate rainfall at most places with heavy to very heavy rainfall at a few places with isolated extremely heavy falls is likely over coastal Andhra Pradesh and heavy rainfall at isolated places is likely over coastal Odisha & adjoining coastal West Bengal.

**12<sup>th</sup> May:** Light to moderate rainfall likely at a few places with **heavy rainfall** at isolated places is likely over coastal areas of Odisha and West Bengal.

### (ii) Wind warning

- Gale wind speed reaching 80-90 kmph gusting to 100 kmph is prevailing around the system center over Westcentral Bay of Bengal. It would gradually decrease become 60-70 Kmph gusting to 80 Kmph by today evening over the same region. Further, it would decrease to 40-50 Kmph gusting to 60 Kmph over Westcentral Bay of Bengal on 12<sup>th</sup> May.
- Squally wind speed reaching 55-65 kmph gusting to 75 kmph is prevailing along and off Andhra Pradesh coast. It is likely to increase and become gale wind speed reaching 70-80 kmph gusting to 90 kmph in the morning hours of 11<sup>th</sup> May along & off Andhra Pradesh coast (Krishna, East & West Godavari, Yanam of Puducherry UT and Visakhapatnam districts) and further, it would decrease to 45-55 Kmph gusting to 65 Kmph over the region.
- Squally wind speed reaching 40-50 kmph gusting to 60 kmph is likely to continue along & off Odisha coast and West Bengal coast on 11<sup>th</sup> to 12<sup>th</sup> May.

#### (iii) Sea condition

Sea condition is likely to be high over westcentral & adjoining northwest Bay of Bengal on 11<sup>th</sup> May and very rough to rough over the same region on 12<sup>th</sup> May.

### (iv) Storm Surge warning (Graphics enclosed)

Storm surge of height about 0.6 m above astronomical tide is likely to inundate low lying areas of Krishna, East & West Godavari, Yanam of Puducherry UT and Vishakhapatnam districts of Andhra Pradesh.

### (iv) Fishermen Warning (Graphics enclosed)

- Total suspension of fishing operations over westcentral Bay of Bengal on 11<sup>th</sup> and over northwest Bay of Bengal till 12<sup>th</sup> May.
- Fishermen are advised not to venture into westcentral Bay of Bengal along and off Andhra Pradesh and Odisha coasts on 11<sup>th</sup> May and into Northwest Bay of Bengal till 12<sup>th</sup> May.

Fishermen out at sea are advised to return to coast.

#### (v) Advisory for offshore activities

• Regulate offshore operations till 12<sup>th</sup> May.

## (vi) Damage expected: (for Krishna, East & West Godavari, Yanam of Puducherry UT and Vishakhapatnam districts of Andhra Pradesh)

- Damage to thatched huts.
- Minor damage to power and communication lines due to breaking of tree branches.
- Major damage to Kutcha and minor damage to Pucca roads.
- Damage to paddy and other standing crops, banana, papaya trees and orchards
- Inundation of low lying areas

## (vii) Action Suggested: (for Krishna, East & West Godavari, Yanam of Puducherry UT and Vishakhapatnam districts of Andhra Pradesh)

- Stay in safe places
- Check for traffic congestion on your route due to heavy rain before leaving for your destination.
- Follow any traffic advisories that are issued in this regard.
- Avoid going to areas that face the water logging problems often.

The system is under continuous surveillance and the next bulletin will be issued at 0830 hours IST of today, the 11<sup>th</sup> May, 2022.

(Ananda Kumar Das) Scientist-E, RSMC, New Delhi


Copy to: ACWC Kolkata/ ACWC Chennai/ CWC Bhubaneswarr/CWC Vishakhapatnam/MO Port Blair

*LEGEND*: **Heavy Rainfall**: 64.5 to 115.5mm, **Very Heavy Rainfall**: 115.6 to 204.4mm **Most Places**: more than 76% of total stations, **Isolated Places**: Less than 25% of total

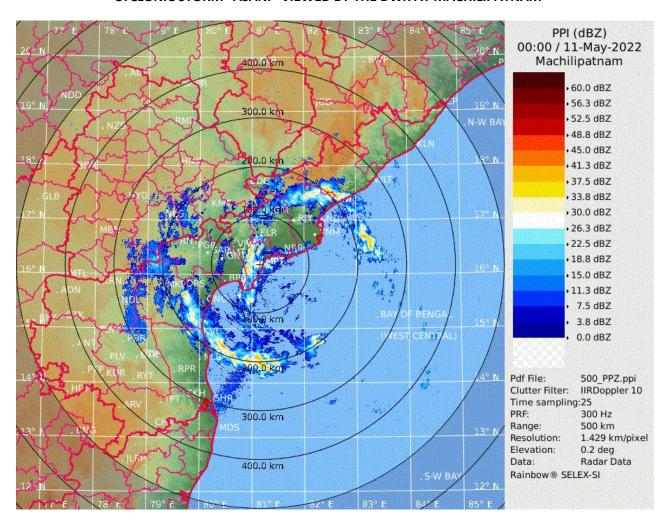
SAT : INSAT-3D IMG IMG\_TIR1\_TEMP 10.8 um 10-05-2022/(1930 to 1956) GMT 11-05-2022/(0100 to 0126) IST



L1C Mercator



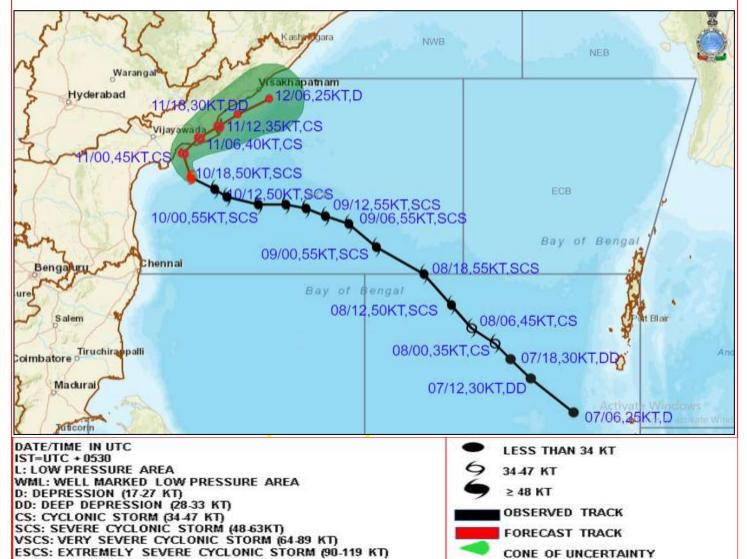
### CYCLONIC STORM "ASANI" VIEWED BY THE DWR AT MACHILIPATNAM





SuCS: SUPER CYCLONIC STORM (≥ 120 KT)

# FORECAST TRACK AND INTENSITY OF CYCLONIC STORM 'ASANI' ALONGWITH CONE OF UNCERTAINTY OVER WESTCENTRAL BAY OF BENGAL BASED ON 1800 UTC OF 10<sup>TH</sup> MAY 2022



STATIONS	DISTANCE(KM) AND DIRECTION FROM STATIONS		
STATIONS	11.05.22/1800		
KAKINADA	60,ENE		
GOPALPUR	330,SW		
VISHAKHAPATNAM	90,SW		
PURI	440,SW		

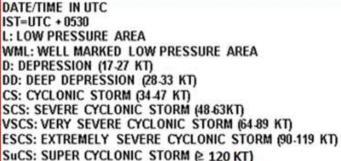
	Forecast distance (km) and direction of the centre from nearest 5 coastal stations							
Forecast Date and Time	Lead Period	Lat	Lon	Station 1	Station 2	Station 3	Station 4	Station 5
10.05.22/1800	0	15.5	81.6	MACHILIPATNAM/ FRANCHPET (92,SSE)	NARSAPUR (104,S)	BAPATLA (129,ESE)	VIJAYAWADA /GANNAVARAM (143,SE)	NIDADAVOLE (148,S)
11.05.22/0000	6	16.1	81.4	MACHILIPATNAM/ FRANCHPET (29,ESE)	NARSAPUR (49,SW)	VIJAYAWADA /GANNAVARAM (80,SE)	NIDADAVOLE (84,SSW)	VIJAYAWADA (96,ESE)
11.05.22/0600	12	16.5	81.8	NARSAPUR (13,NE)	NIDADAVOLE (44,SSE)	KAKINADA (68,SW)	MACHILIPATNAM/ FRANCHPET (77,ENE)	VIJAYAWADA /GANNAVARAM (107,E)
11.05.22/1200	18	16.8	82.3	KAKINADA (18,SSE)	TUNI (67,SSW)	NARSAPUR (76,ENE)	NIDADAVOLE (76,E)	MACHILIPATNAM/ FRANCHPET (140,ENE)
11.05.22/1800	24	17.1	82.8	TUNI (38,SE)	KAKINADA (63,ENE)	VISHAKHAPATNAM (87,SW)	NIDADAVOLE (133,ENE)	NARSAPUR (139,ENE)
12.05.22/0600	36	17.5	83.6	VISHAKHAPATNAM (40,SE)	KALINGAPATAM (109,SSW)	TUNI (113,E)	KAKINADA (158,ENE)	KORAPUT (174,SSE)

N: NORTH NNE: NORTH-NORTHEAST NE: NORTHEAST ENE: EAST-NORTHEAST E: EAST ESE: EAST-SOUTHEAST SE: SOUTHEAST SSE: SOUTH-SOUTHEAST S: SOUTH SSW: SOUTH-SOUTHWEST SW: SOUTHWEST WSW: WEST-SOUTHWEST W: WEST WNW: WEST-NORTHWEST NW: NORTH-NORTHWEST



FORECAST TRACK AND INTENSITY ALONGWITH QUADRANT WIND DISTRIBUTION CYCLONIC STORM 'ASANI' OVER WESTCENTRAL BAY OF BENGAL BASED ON 1800 UTC OF 10<sup>TH</sup> MAY 2022





IMPACT OVER THE SEA				
MSW (knot/kmph)	Impact	Action		
28-33 (52-61)	Very rough seas	Total suspension of fishing operations		
34-49 (62-91)	High to very high seas	Total suspension of fishing operations		
50-63 (92-117)	Very high seas	Total suspension of fishing operations		
≥ 64 (≥118)	Phenomenal	Total suspension of fishing operations		

34-47 KT

≥ 48 KT

OBSERVED TRACK

FORECAST TRACK

28-33 KT (52-61 KMPH)

≥ 64 KT (≥118 KMPH)

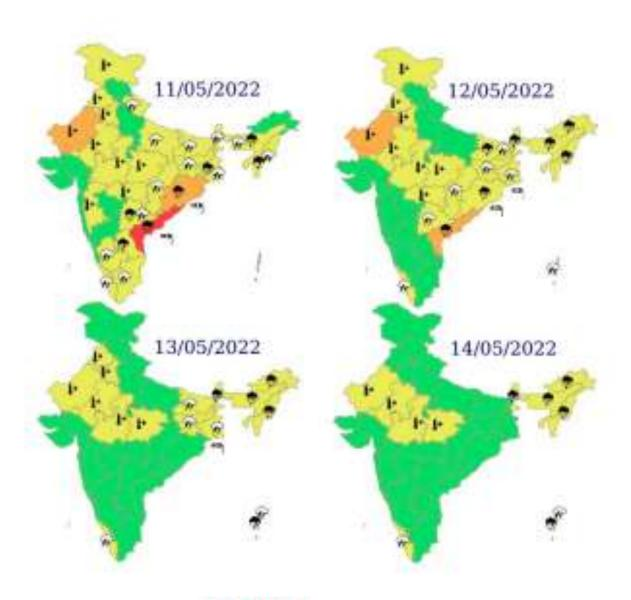
34-49 KT (62-91 KMPH)

50-63 KT (92-117 KMPH)

CONE OF UNCERTAINTY

AREA OF MAXIMUM SUSTAINED WIND SPEED:

## **Heavy rainfall warning Graphics**



### WARNING

WARNING (TAKE ACTION)

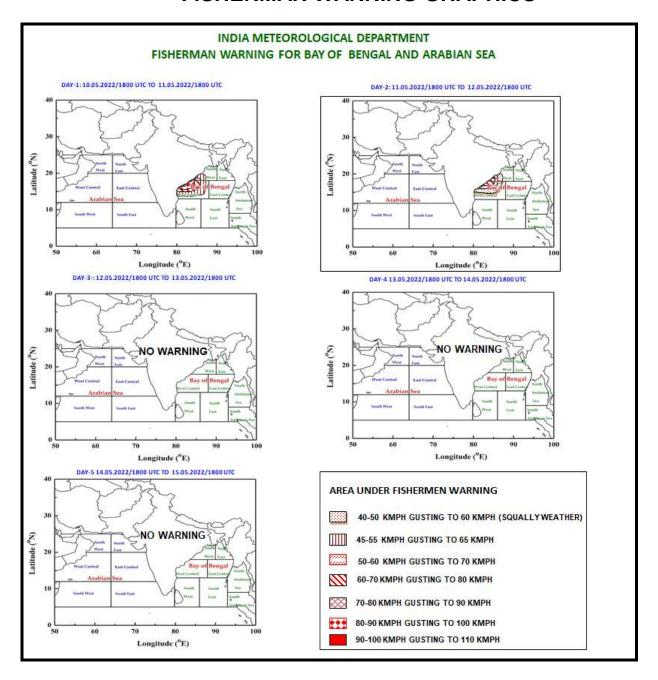
ALERT ( BE PREPARED)

WATCH (BE UPDATED)

NO WARNING (NO ACTION)



### **FISHERMAN WARNING GRAPHICS**



### STORM SURGE HEIGHT INFORMATION:

\* The below listed surge heights are over and above astronomical tide.

MANDAL/TALUK	DISTRICT	STATE / UNION TERRITORY	NEAREST PLACE OF HABITATION		EXPECTED INUNDATION EXTENT (km)
Yanam	Yanam	Puducherry	Yanam	0.3-0.6	Upto 0.16
Kakinada	East Godavari	Andhra Pradesh	Polekurru	0.3-0.6	Upto 0.11
Amalapuram	East Godavari	Andhra Pradesh	Nimmakayala Kothapalle	0.3-0.4	Upto 0.15
Pithapuram	East Godavari	Andhra Pradesh	Ponnada	0.3-0.4	Nil

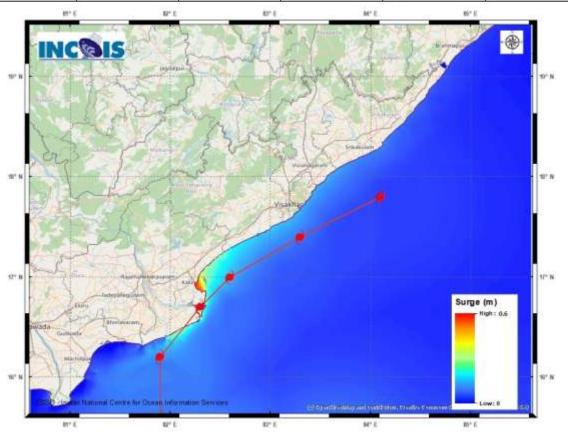


Figure: Storm Surge Map